




Hurricanes Matthew and Irma Category B Emergency Berm Restoration Project

→ FSBPA 35th National Conference on Beach Preservation Technology Feb 2-4, 2022

Melcome



Agenda

- Project Background
- Project Overview Reach Limits
- Project Overview Reach Volumes
- Challenges & Solutions
 - Design & Permitting
 - Threatened and Endangered Species
 - Dune Planting
 - Sand Fencing and Boardwalk Variation
 - Fill Sources Mine Locations
 - Construction Schedule and Sequencing
- Current project status

Project background

- St. Johns County was impacted by two major hurricanes:
 - Hurricane Matthew- 2016, Category 5 storm
 - Hurricane Irma- 2017, Category 5 storm
- FEMA Environmental Assessment complete in 2019
- St. Johns County brings Continental Heavy
 Civil (CHC) and GHD under contract as
 Design-Build Team in March 2021 to restore 20
 miles of impacted Atlantic Ocean Shoreline
 - Design and Construct the repair of vulnerable upper beach berm and dune
 - Over 8 individual reaches and 20 miles of shoreline, up to 750,000 CY of sand sourced from inland mines and placement via truck haul

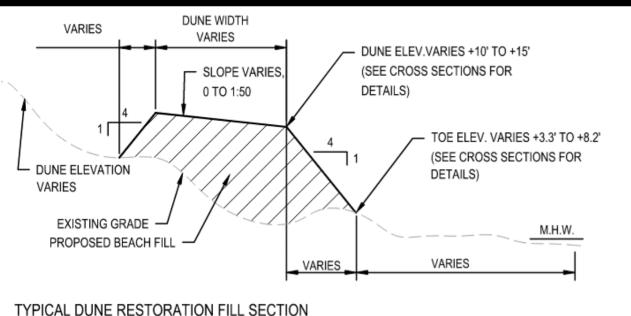


Project overview - Reach volumes

St. Johns County – FEMA Category B Berms – Matthew & Irma Totals								
		Length		Volume				
Beach	Reach	ft	mi	су	cy/lf			
Ponte Vedra Beach I	R1-R23	22,822	4.3	187,539	8.2			
Ponte Vedra Beach I	R23-R46.2	24,106	4.6	194,490	8.1			
South Ponte Vedra	R67-R76	9,366	1.8	68,031	7.3			
Vilano Beach I	R117.5-R122	5,008	0.9	31,140	6.2			
Vilano Beach II	R122-R122.37	370	0.07	1,308	3.5			
Butler Beach	R151-R173	22,272	4.2	89,695	4.0			
Crescent Beach	R173-R193.65	20,811	3.9	156,989	7.5			
Summer Haven	R197-R198.4	1,671	0.3	18,933	11.3			
	Totals	<u>106,426</u>	<u>20.16</u>	<u>748,125</u>				

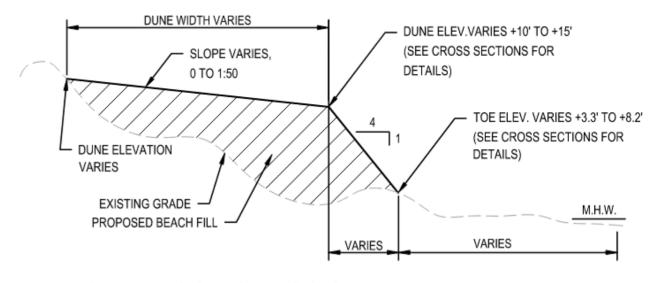
Challenges & Solutions

Design & Permitting



SCALE: NTS

- FEMA authorized funding timeframe constraint
- Design-Build Team fast-tracked 60% design submittal and Florida Joint Coastal (JCP) application – both completed in six weeks
- Permit secured within three months of application
 - 15 year duration covering current sand placement and future events

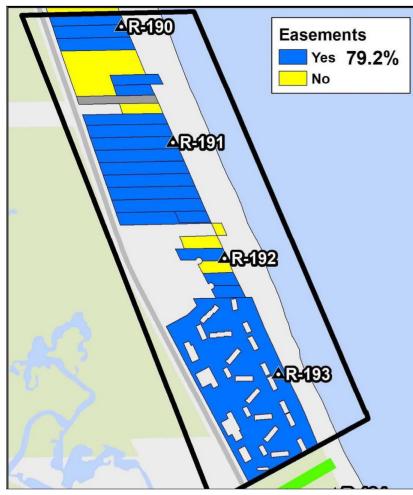


TYPICAL DUNE RESTORATION FILL SECTION

SCALE: NTS



Design & Permitting







Initial Easement Map

Original

Final

Threatened and Endangered species

Requirements:

- USFWS 2008 BO Emergency FEMA berm repair in Florida
- FEMA 2019 EA / FONSI Emergency beach berms in St. Johns County

Wildlife Identified within project limits -

- Marine Turtles
 - FWC approved permit holders able to survey, monitor, and relocate
 - Construction requirements: No fill compaction, no lighting
 - Nesting Season: April 15 through November 30
 - Density of nesting controlled construction sequencing

Migratory Birds

- Survey required
- Piping Plover Nesting Season: July 15 through May 15

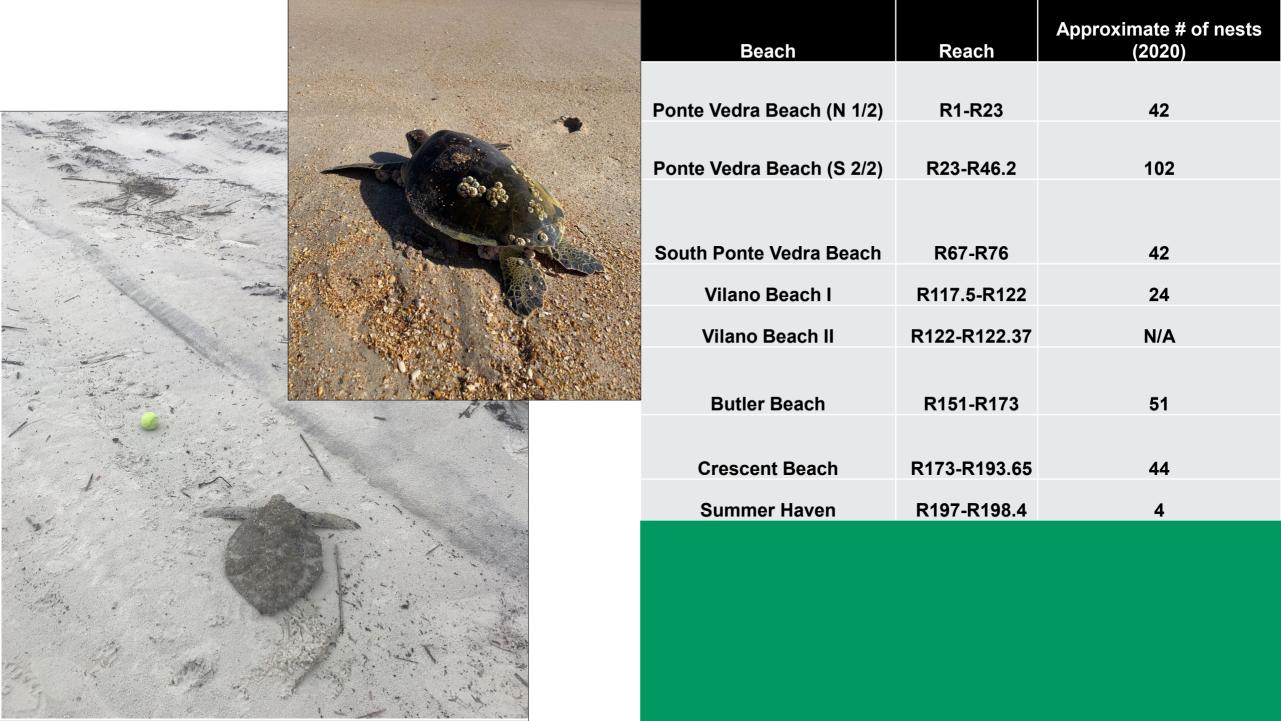
- Beach Mice

- Best management practices: Staging, access, and signage
- Gopher Tortoises
 - Survey of access points required
 - Avoidance or relocation. To date, 114 adult gopher tortoises relocated!



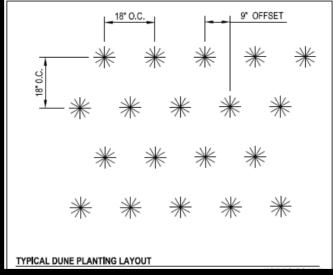
Threatened and Endangered species

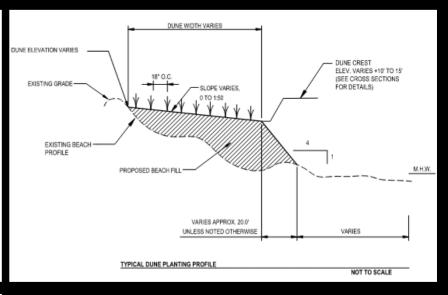




Typical dune planting







PLANTING DETAILS								
PLANT TYPE	SCIENTIFIC NAME	PERCENT DISTRIBUTION	QUANTITY (APPROX)	SIZE	SPACING			
SEA OATS	UNIOLA PANICULATA	100%	850,000	2" LINER	18" O.C.			

- Estimated 1.4 million Sea Oats
- At least 4 emergent stems and no less then 8"
- Planted 18" on center
- Planted to depth of 6"-8"
- Fertilizer and Hydrogel

Typical dune planting








Sand Fencing and Boardwalk Variation

- Sand fencing varying in location, size, condition, and material
- Boardwalks not constant in length, height, condition



Sand Fencing and Boardwalk Variation

Historic shipwreck, likely the Caroline Eddy

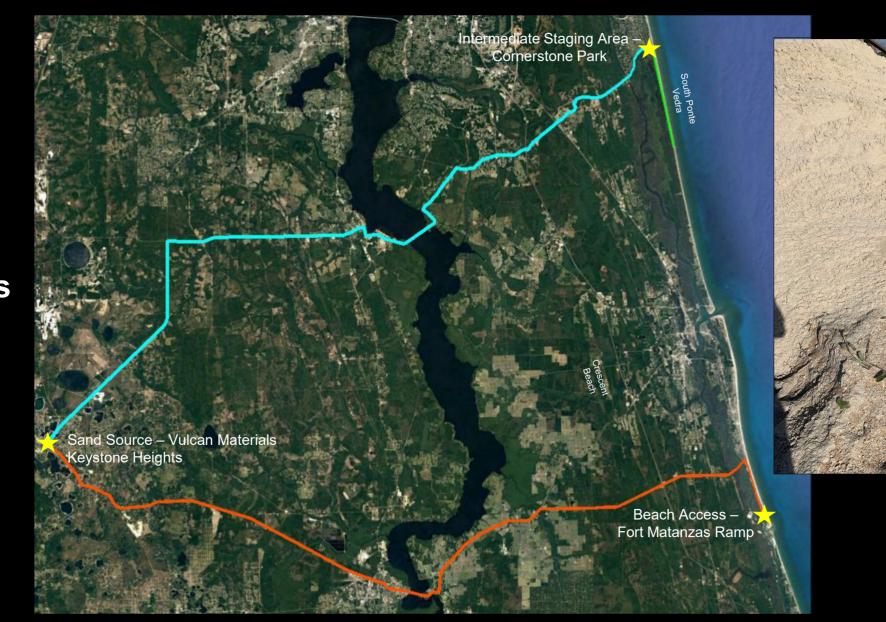




Inland sand sources



- FEMA Funding required inland sand sourcing and therefore mechanical/ truck haul placement
- Miles of shoreline with limited public access locations
 - CHC coordinated private residential access points
 - Extensive parcel improvement and restoration required
 - Reduced access points increases haul distances and reduces efficiencies
- Current labor shortage of inland mine drivers and truck availability
 - Limiting construction schedule based on material availability



Fill Sources

- Mine
Locations

-

Construction schedule & sequencing

- Schedule:
 - Begin sand placement construction:
 - Crescent Beach September 20, 2021 (Completed November 3, 2021)
 - South Ponte Vedra October 15, 2021 (Completed February 1, 2022)
 - Ponte Vedra I November 29, 2021
 - Ponte Vedra II January 13, 2022
- Sequencing
 - Public Impact
 - Micklers Closing
 - Full Beach Closures
 - Beach Access Closures
 - Safety Concerns with Construction Activity
 - Environmental Impact
 - Strategically started certain segments after peak nesting season
 - Worked closely with turtle patrol to work while nest were present
 - Avoid Gopher tortoise habitat

Current project status





- Ponte Vedra Beach 1 In process 13%
- Ponte Vedra Beach 2 In process 8%
- South Ponte Vedra Beach In process 95%
- Crescent Beach Completed sand placement and planting











Contacts

Melissa Burns, PE

Structural Engineer GHD Phone (407) 708-6105 Email Melissa.Burns@GHD.com

Stephen Hammond, EIT

Coastal Environment Project Manager St. Johns County Disaster Recovery Phone (904) 209-0272 Email Shammond@sjcfl.us





